

## YOUR DESTINATION

For the sixth time in a row, Chile was selected as the world's leading adventure tourism destination. This recognition was bestowed at the 27th version of the World Travel Awards, considered the "Oscars" of tourism. This accolade demonstrates the potential of the South American country's striking geographic contrasts, providing tourists with incomparable natural scenery for sports and adventure tourism.

Among the natural landscapes that Chile has to offer, several stand out as particularly unique but none like the well preserved routes of Torres del Paine National Park, which was selected as the 8th Wonder of the World with some of the best hiking in Patagonia.

The changing and extreme climatic conditions of this place, make life here, not for anyone. Species that interact and evolve in a balanced way and in constant cooperation with the environment, invite us to discover the secrets of our mother nature in such an incredible place.

You are about to immerse yourself in the W circuit, which has been chosen by Wikiexplora as "The greatest treks in the world".

It consists of three valleys that make up this trekking in the heart of the Torres del Paine Massif, giving it this peculiar form of W; Ascencio Valley, French Valley, and Grey Valley, without a doubt will make you feel amazed and small.

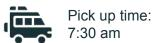
A place that we like to refer to as Nature's Paintbrush.



## **DAY 01**

#### Base of the Towers













Starting our walk from Reserva Cerro Paine, it will take us 1 ½ kms to approach the beginning of the Ascencio Valley. From this point it will take us about 2 hrs to walk steadily up the next 3 kms to reach Refugio Chileno, where we will pause to recover energy.

300 this section ascend about meters. We will continue climbing gently one more hour through a beautiful forest of Lengas, crossing pristine water courses with beautiful views of the Valley to reach an altitude of approximately meters.

After a well-deserved rest in the forest, we will begin to walk the last stretch of our objective, through a large moraine left by the Torres Glacier. It will take us about 1 hour to 300 walk last kilometer with meters altitude

The terrain becomes more abrupt in this section, as we will walk through the huge terminal moraine that left the glacier in its path, encountering materials such as sand, gravel and mostly stones, which will serve as stairs.

#### **▶** Type of accommodation: Chilean Refuge or Camping









# DAY 02 Cuernos del Paine

After waking up in Refugio Central we will have a good breakfast that will give us enough energy for this day, we will begin walking towards the west, following a trail that has no difficulty compared to what we did the day before.

On the way we will have a great view of the Nordenskjold lake while we begin to get closer to the base of the Cuernos del Paine, a steep rock formation that rises up to 2.600 masl.

6 hours will take us to reach a nice and cozy place which has a wonderful view i, in this place we can relax for the rest of the day, appreciating an astonishing view of the Nordenskjold lake on one side and the Cuernos del Paine to the other.

The guides will do a small briefing of what comes next during dinner.


#### ▶ Type of accommodation:

Cuernos Refuge or Camping



# **DAY 03**

#### Paine Grande



After breakfast we prepare our backpack and poles to begin the third day of our adventure.

Walking for approximately one hour , we will reach the Italiano Campsite, named after an expedition that settled their base camp in this area. We take a small rest and begin an uphill section on the side of a moraine. In this section we have to ascent 250 mts in 1  $\frac{1}{2}$  kms that could take us 1 hour.

From high above, we'll have the chance to see the lakes and its colors, the French Glacier falling from Paine Grande's summit and in the other side we will have the imposing Cuernos del Paine with its different rock colors on its summit.

We return the same path and continue walking along the base of Mt Paine Grande until we reach the lodge that will be our home for the night.

#### ▶ Type of accommodation:

Paine Grande Refuge or Camping







Distance: 14 kms



# **DAY 04**

### Grey Valley- Glaciar Grey










After having the chance to see the sunrise with a view of the Pehoe Lake, we head towards the Grey Valley, an imposing 13 km trail that will take us closer to this big mass of ice and one of the 47 different arms that detach from the Southern Ice fields. Over 350 kms of ice that end right here, in Torres del Paine National Park.

We will have the chance to see all 3 faces of this big glacier. This area is also known to be the most exposed to the climatic conditions being well represented through the strength of wind gusts.

Once in the lodge we will have spare time to get closer to the glacier or walk around exploring the area accompanied by a guide before dinner is served.

#### Type of accommodation:

Grey Refuge or Camping



# After spending our last night in this wonderful mountain lodge and having the last view of the sunrise, we begin our final hike, and what a better way than taking a Catamaran early in the morning that will take us closer to the Grey Glacier, a 2 hour boat ride that will put us in scale with nature. This area is on the most windy corner of the Park, which makes this navigation a weather pending activity.

After the Grey Navigation, our vehicle will be awaiting to take us back to our accommodation

#### ▶ Type of accommodation:

Hotel Vendaval or Tranfer out










# DAY 05 Grey Navigation- Transfer out



# **Additional Information**

#### **Accomodation**

- **Refuge Accommodation:** Due to adaptations to prevent the spread of COVID-19, only reservations per entire room will be allowed. Each room has 6 single beds.
- **Camping Accommodation:** Camping Full Equipment / double occupancy: 2 people in 1 tent.

#### **Transportation**

- Accomodation to Beginning of W Trek: Included.
- Last day of W trek towards accomodation: Included.

# 8 0 0

# La distancia representada por la grilla es aproximadamente 4 km. TEMPORADA 2017 - 2018 ${\it Mapa usado sólo como referencia de orientación turística, sin propiedades cartográficas. En ningún caso intenta definir fronteras o límites territoriales.}$





#### HORARIOS DE CIERRE DE SENDEROS

Sede Administrativa – Refugio Paine Grande
Refugio Paine Grande – Area de saumpor Italiano
Area de akampar Italiano – Maredo Pibitario
Area de akampar Italiano – Area de acampar Italiano
Area de akampar Italiano – Area de acampar Faneries
Area de akampar Italiano – Refugio Dio Greenos
Refugio Los Grenos – Hotel Las Torres
Hotel Las Torres – Refugio Chileno
Refugio Chileno – Area de acampar Torres
Hotel Las Torres – Area de acampar Serion
Area de acampar Torres – Maredo de las Torres
Hotel Las Torres – Area de acampar Los Portos
Area de acampar Serion – Refugio Dickson
Refugio Dickson – Area de acampar Los Portos
Area de acampar Tos Perros – Area de acampar Paso
Area de acampar Teso – Refugio Dickson
Refugio Dickson – Parea de acampar Teso
Area de acampar Teso – Refugio Decenor

- \*Solo referencia, el tiempo necesario para completor el t
- \*\* Horario de referencia, aplica en época de verano y en ambo.
- --- Estos senderos se encuentran en propie

Autorizada su circulación por resolución N° 124 del 29 de octubre de 20 Limites del Estado.

La edición y circulación de mapas, cartas geográficas u otros impresos y docur con los límites y fronteras de Chile, no comprometen, en modo alguno, al Esta 2°, letra g) del DFL N°83 de 1979 del Ministerio de Relaciones Exteriores. Torres del Paine map



#### INCLUDED:

- ► Park Tickets
- ► Accommodation.
- ► Full Board (Not extras in Lodges).
- ► Transfer in/out Airport.
- ▶ Bilingual guide.
- ▶ Grey Glacier Navigation.

#### NOT INCLUDED:

- Personal gear.
- Additional options in Lodges
- ▶ Flights



## RECOMMENDED EQUIPMENT



Hat



Upper Base Layer



Sunglasses



HeadLamp



Gloves



Sunscreen



Trekking Poles



Day Pack 40lt



Waterproof jacket



1lt Water bottle



Trekking Shoes



Waterproof pants





### CONTACT



reservas@exploreaitue.cl



+56998535918



Torres del Paine, Chile